Eyre Peninsula Goannas A rural citizen science project

Background

- Rosenberg's goanna (Varaunus rosenbergi) ightarrow
- Once widespread across Australia ightarrow

Your

Your sighting

- Listed as vulnerable in South Australia ightarrow
- Kangaroo Island thought to be last stronghold igodol
- How many do we have in SA? ightarrow

Methodology

- Minimal funds available ightarrow
- Focused on Coffin Bay and Lincoln National Parks ightarrow
- Web portal www.epgoannas.com.au
- Paper data sheets ightarrow
- Sightings verified by photos ullet
- Promotion via banners and social media igodol
- Education sessions at local schools ullet

Outcomes

- People want to contribute through citizen science!
- Over 1100 sightings

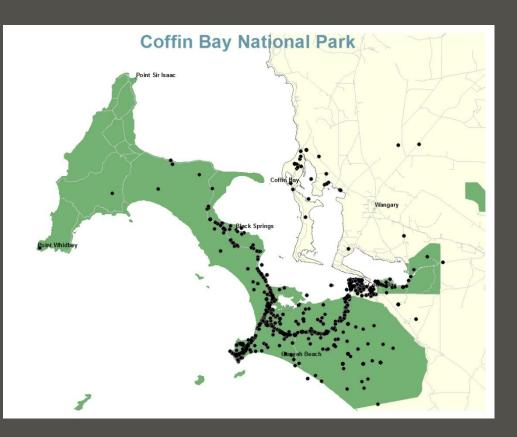


Entrance to Lincoln National Park

Goanna spotting



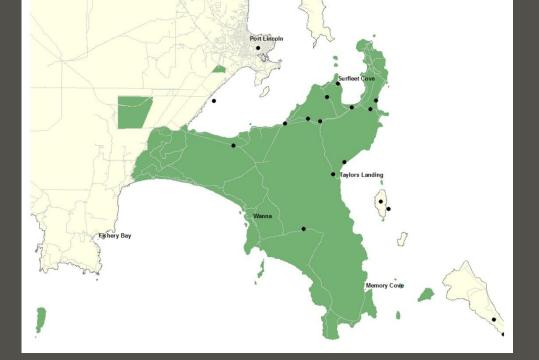
Sightings before EP Goannas



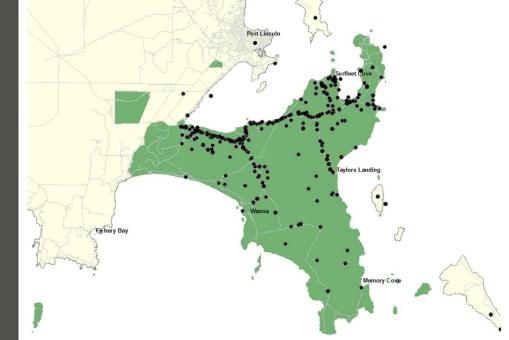
Sightings since EP Goannas



- Local, interstate and international contributions ullet
- Increased community awareness igodot
- Data available through Biological Databases of SA ullet
- Flickr gallery of photos ullet
- Greater understanding of goanna distribution ullet
- Fostered other citizen science projects including ightarrowEP Koalas, EP Native Fish and EP King Tides



Sightings before EP Goannas



Sightings since EP Goannas





National Landcare Program



National Parks South Australia